# WELBORNE

**COMMUNITY FORUM** 

John Beresford Managing Director Buckland Development Ltd

## The Vision for Welborne

- Develop a community that is attractive and well planned
- Design a place that is distinct and characterful
- Create a vibrant community for all
- Support the health and well-being of residents
- Build in resilience and sustainability
- Adopt a long-term stewardship approach



## The Vision for Welborne

- Develop a community that is attractive and well planned
- Design a place that is distinct and characterful
- Create a vibrant community for all
- Support the health and well-being of residents
- Build in resilience and sustainability
- Adopt a long-term stewardship approach

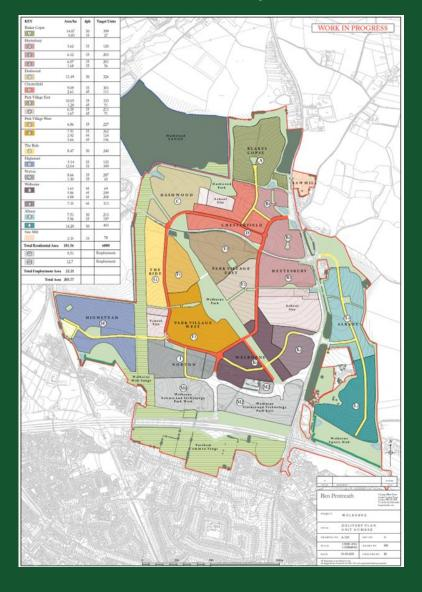


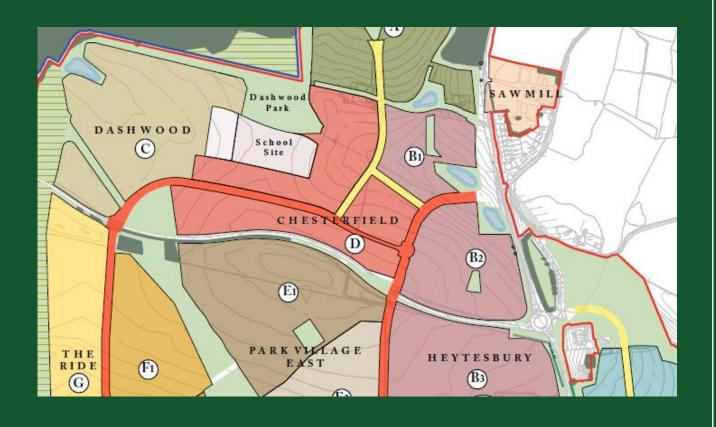
## Progress Update

- Outline Planning Permission Granted
   September 2021
- Planning condition discharged related to motorway funding in November 2021
- Site investigations begun Spring 2022



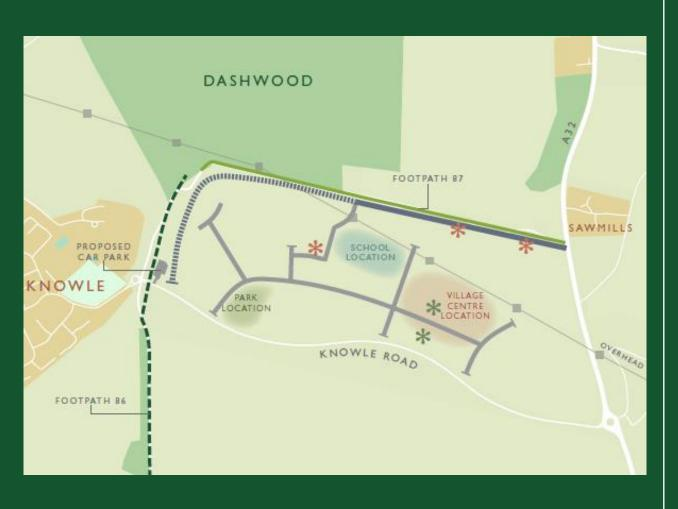
## A focus on delivery.





## Initial Infrastructure Applications





Design - What will Welborne look like??

## The case for doing something different









## Housing Delivery Issues in the UK

- The UK is dominated by the volume house builders with a financial model that is focussed upon ROCE.
- These fixed models of delivery are at odds with long term placemaking.
- Do we accept the consequence of following the standard model for delivering homes, or do we hold our ambition and invent a new model?





## Places we like

Built form and buildings











## Places we like









WELBORNE

## The key principles of our approach

Architecture Landscaping & **Building Placemaking Stewardship** 

## How we set the benchmark for everlasting quality?

Town Architect - Ben Pentreath



Landscape Architect – Kim Wilkie



## Controlling Quality of Design at Welborne

### Design Codes – a tiered approach

- Strategic Design Code
- The Street Manual
- Neighbourhood Code

### STRATEGIC DESIGN

#### I. An introduction to Welborne

- Vision
- Illustrative masterplan
- Neighbourhood structure

### 2. Explaining the Strategic Design Code

- Its objectives and how to use the Code
- 3. Strategic masterplans and townwide regulations
- 4. Landscape
- 5. Character elements
- The design elements that will shape Welborne's character
- 6. Neighbourhoods
- Characteristics and key components of each neighbourhood
- 7. Technical principles
- Site-wide principles that apply to all neighbourhoods

### WELBORNE STREETS MANUAL

### Purpose of Welborne Streets Manual

#### 2. Street design principles

### 3. Adoption, management and maintenance

- Role of Welborne Garden Village Trust
- 4. Street strategies
- How streets will look, feel and function
- 5. Street layout
- Typical street, junction and driveway types
- Special places
- 6. Technical principles for streets

#### NEIGHBOURHOOD Design codes

### Explaining the Neighbourhood Design Code


- Its objectives and how to use the Code
- 2. Neighbourhood context
- 3. Illustrative plan
- How the neighbourhood will be brought forward
- 4. Neighbourhood layout
- 5. Landscape strategy
- Built form
- Design requirements relating to appearance, scale, materials and details of buildings
- 7. Points of delight
- 8. Key infrastructure requirements
- Schools etc

#### 9. Applying the design principles

- Guidance for code-compliant design
- 10. Property owners guidance
- For owners wishing to carry out development or alterations
- 11. Compliance checklist

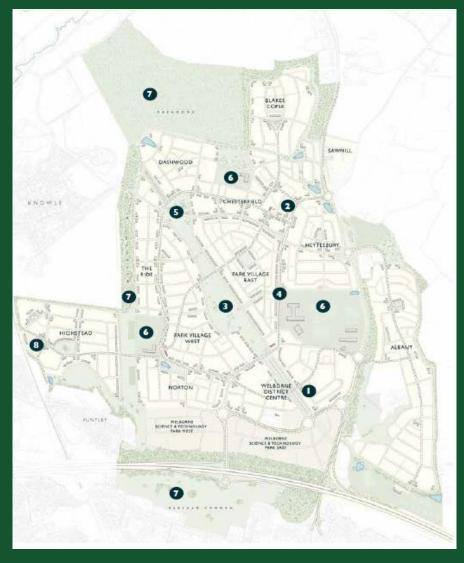
# Strategic Design Code

- In preparation expected submission before end of October
- Covers entirety of Welborne
- Requirement of Outline Planning Permission
- Significant Pre-application
  Discussions with FBC over last
  year




# Strategic Design Code

- Controls how Welborne will be delivered
- Provides additional design detail to support parameter plans
- Ensures the Masterplan, design quality and vision for Welborne are delivered



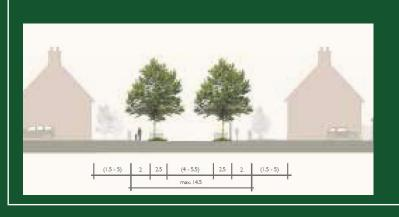
# Strategic Design Code

- 14 Neighbourhoods, each with their own character and identity
- Architectural, landscape and technical requirements
- Sets framework to enable further Neighbourhood Design Coding

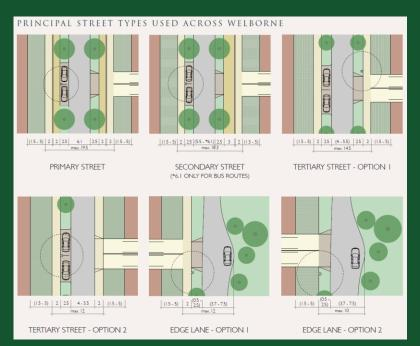


# Street Design Manual

- Sets technical principles for street design
- Agreed with Hampshire County Council Highways Team
- Allows for streets which reflect the design aspirations of Welborne









# Neighbourhood Codes





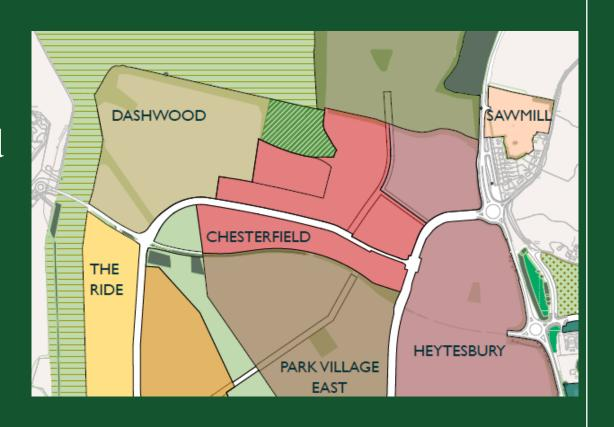
frontage on opposing side of the street.

Webome Wey-Knowle Road juricion, to

KEY COMPONENTS (Must be

# First Residential Development

- North of Knowle Road
- Housebuilder Partners Selected
- Neighbourhood Code being prepared
- Reserved Matters Applications expected early 2023





## Placemaking

### Upfront investment:

- The village centre
- The first primary school
- Dashwood
- Onsite public open space
- Trees





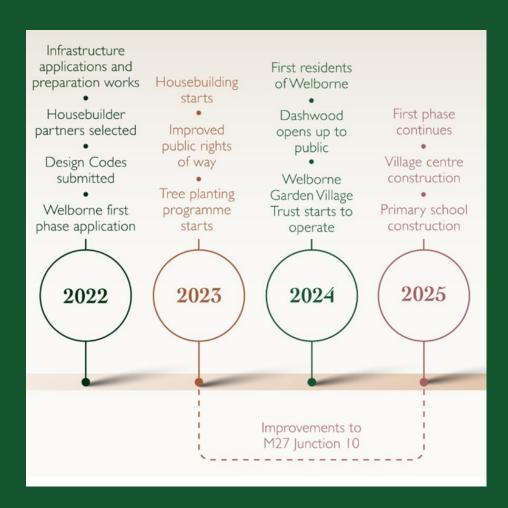


# Next Steps

- Submission of Strategic Design Code and Street Design Manual
- Further infrastructure planning applications
- First Neighbourhood Design Code and Residential
- planning applications

Future Forum Mtgs – Suggested Topics:

The Welborne Build Partnerships
Employment Space at Welborne
'Local First' approach to opportunities
Stewardship - The Welborne Garden Village Trust
Local Archaeology



## Thank You

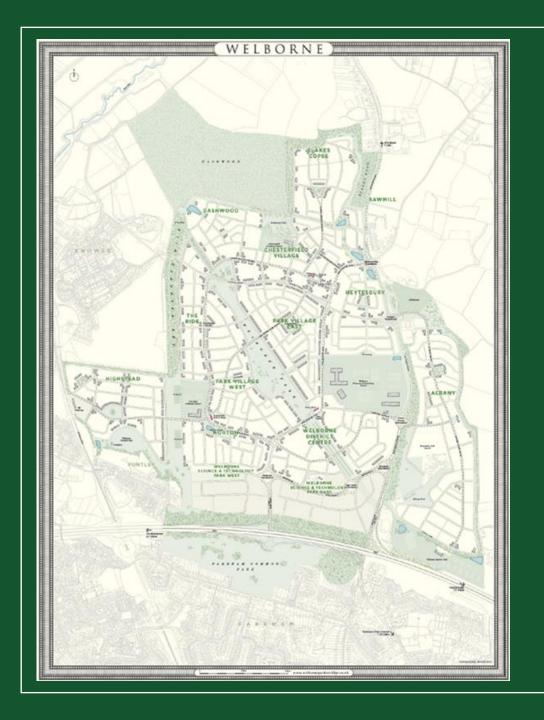
Please follow us on Social Media

- in @Welborne UK
- @ welborneuk
- f @Welborneuk
- 🦅 @ WelborneUK

For more information and any enquiries please contact us via:

welborne.co.uk

 $welborne @\,buckland development.com$ 



## Key ingredients for quality

